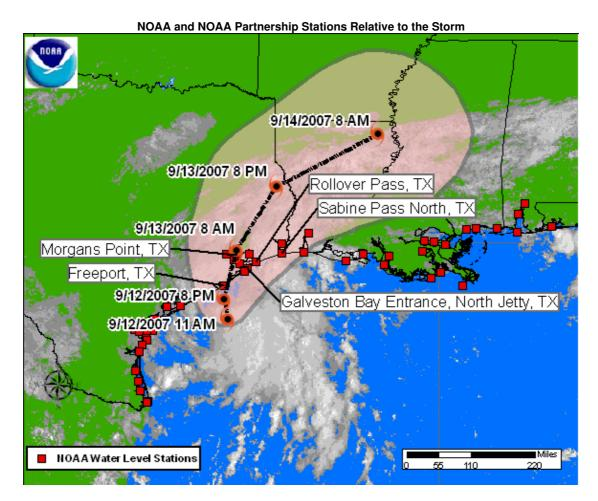
Tropical Storm HUMBERTO QUICKLOOK, POSTED 13:00 CDT 09/12/2007





Tropical Storm HUMBERTO QUICKLOOK Posted: 13:00 CDT 09/12/2007



Storm Analysis

Plots below update automatically.

Water levels along the coast of Texas and in the Galveston Bay are elevated to 0.5 to 1 ft above predicted. Levels have been significantly elevated since 9/9/07.

.....

Select <u>NHC</u> Advisory text:

TROPICAL DEPRESSION STRENGTHENS INTO A TROPICAL STORM.

A TROPICAL STORM WARNING HAS BEEN ISSUED FROM PORT O'CONNOR TEXAS TO CAMERON LOUISIANA.

1300 CDT POSITION 28.3 N 95.1 W ABOUT 70 MILES SOUTH-SOUTHWEST OF GALVESTON TEXAS. MOVEMENT TOWARD NORTH NEAR 6 MPH. MAXIMUM SUSTAINED WINDS 45 MPH. MINIMUM CENTRAL PRESSURE 1005 MB.

THE CENTER OF HUMBERTO SHOULD BE CROSSING THE TEXAS COAST WITHIN THE WARNING AREA TONIGHT.

RAINFALL AMOUNTS OF 5 TO 10 INCHES ARE EXPECTED ALONG THE MIDDLE AND UPPER TEXAS COAST AND IN EXTREME SOUTHWESTERN LOUISIANA WITH ISOLATED MAXIMUM ACCUMULATIONS OF 15 INCHES POSSIBLE.

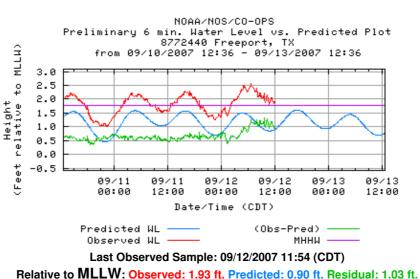
.....

For additional data, please see the <u>CO-OPS webpage</u>. For more information about this product, please see the <u>Storm QuickLook</u> homepage.

Water level analyst: KE

For the purpose of timely release, data contained within this QUICKLOOK have undergone a "limited" NOS Quality Assurance/Control; however, the data have not yet undergone final verification. All data subject to NOS verification.

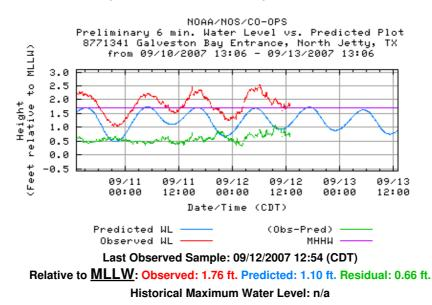
Jump to: Freeport - Water Level, Galveston Bay Entrance, North Jetty - Water Level, Galveston Bay Entrance, North Jetty - Winds, Galveston Bay Entrance, North Jetty - Barometric, Morgans Point - Water Level, Morgans Point - Winds, Morgans Point - Barometric, Rollover Pass - Water Level, Sabine Pass North - Water Level, Sabine Pass North - Winds,



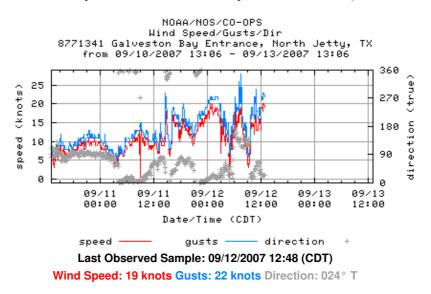
#### Freeport, TX - Station Map Return to List



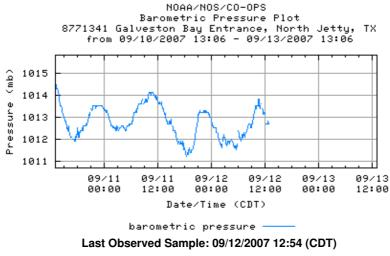
#### Galveston Bay Entrance, North Jetty, TX - Station Map Return to List



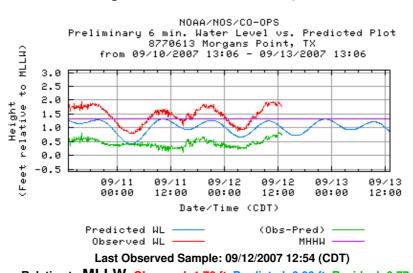




## Galveston Bay Entrance, North Jetty, TX - Station Map Return to List



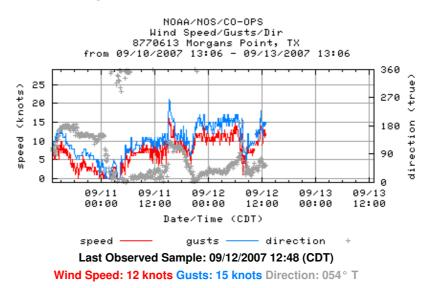
Barometric Pressure: 1012.7 mb

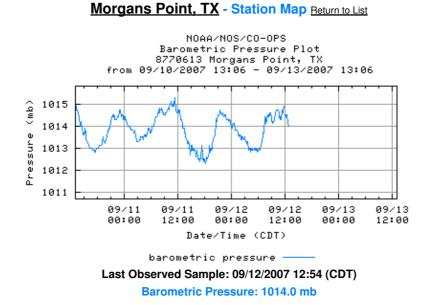


#### Morgans Point, TX - Station Map Return to List

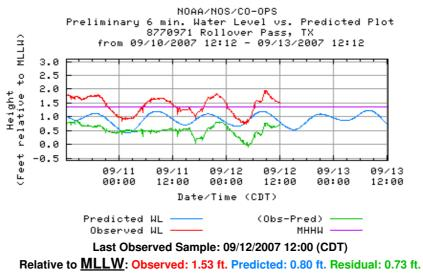


### Morgans Point, TX - Station Map Return to List

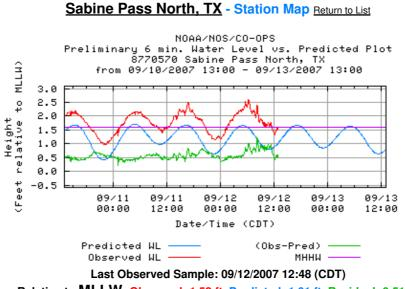






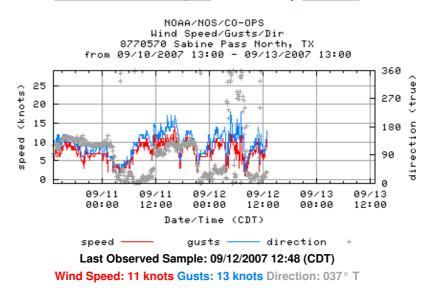


Historical Maximum Water Level: n/a



Relative to <u>MLLW</u>: Observed: 1.52 ft. Predicted: 1.01 ft. Residual: 0.51 ft. Historical Maximum Water Level: 09/11/1998, 3.32 ft. above <u>MHHW</u>

#### Sabine Pass North, TX - Station Map Return to List



# Tropical Storm HUMBERTO QUICKLOOK, POSTED 13:00 CDT 09/12/2007

Center for Operational Oceanographic Products & Services (CO-OPS) | National Ocean Service (NOS) National Oceanic and Atmospheric Administration | U.S. Department of Commerce