

Kahului, HI

Hilo, HI

Kawaihae, HI

Active Stations

Extent TS Force Winds



Tropical Storm DARBY QuickLook Posted: 12:00 HST 07/22/2016

NOAA and NOAA Partnership Stations Relative to the Storm

07/27/16 8 AM

07/25/16 8 AM

Nawiliwili, HI
Mokuoloe, HI
Honolulu, HI

Storm Analysis

As 07/22/2016 12:00 HST, water levels across the Hawaiian Islands are close to or slightly above predictions with levels up to 0.3 ft above normal tide levels. Winds are plotting between 5 an 20 knots, with gusts to 25 knots. Barometric pressure is gradually falling across the region.

Water Level and Meteorological plots available below are updated automatically. A line denoting <u>Mean Higher High Water</u> (MHHW) is displayed to provide an approximate indication of when flooding inundation may occur.

For additional data, please see the <u>Center for Operational Oceanographic Products & Services</u> website. For more information or archived products and reports, please see the <u>Storm QuickLook</u> Homepage.

Analyst: ADM

SELECT CENTRAL PACIFIC HURRICANE CENTERADVISORY INFORMATION:

TROPICAL STORM DARBY ADVISORY NUMBER 45 NWS CENTRAL PACIFIC HURRICANE CENTER HONOLULU HI EP052016 1100 AM HST FRI JUL 22 2016

...DARBY MAINTAINING ITS STRENGTH AS IT HEADS TOWARD THE BIG ISLAND...

WATCHES AND WARNINGS

CHANGES WITH THIS ADVISORY:

A Tropical Storm Warning has been issued for Maui County.

SUMMARY OF WATCHES AND WARNINGS IN EFFECT:

A Tropical Storm warning is in effect for...

- * Hawaii County
- * Maui County, including the islands of Maui, Molokai, Lanai and

Kahoolawe

A Tropical Storm warning means that tropical storm conditions are expected within the warning area within 36 hours.

Interests elsewhere in the Hawaiian Islands should monitor the progress of Darby. Watches may be required for additional islands later today or tonight.

For storm information specific to your area, please monitor products issued by the National Weather Service office in Honolulu Hawaii.

DISCUSSION AND 48-HOUR OUTLOOK

At 1100 AM HST, the center of Tropical Storm Darby was located ABOUT 280 MI ESE OF HILO HAWAII and ABOUT 490 MI ESE OF HONOLULU HAWAII. Darby is moving toward the west near 12 mph. Darby's forward motion is expected to slow slightly Saturday followed by a turn toward the northwest on Saturday night. On the forecast track, the center of Darby is forecast to pass over or near the Big Island on Saturday and Maui on Saturday night.

Maximum sustained winds are near 60 mph with higher gusts. Some weakening is forecast during the next 48 hours.

Tropical-storm-force winds extend outward up to 125 miles from the center.

The estimated minimum central pressure is 999 mb.

HAZARDS AFFECTING LAND

WIND: Tropical-storm-force winds are expected over the Big Island starting late tonight, and are possible over portions of Maui County on Saturday.

SURF: Swells generated by Darby are expected to impact the Hawaiian Islands over the next couple of days, possibly becoming damaging along some coastlines today and Saturday.

RAINFALL: Storm total rainfall of 10 to 15 inches with locally higher amounts...could cause life-threatening flash floods as well as landslides.

NEXT ADVISORY

Next intermediate advisory at 200 PM HST. Next complete advisory at 500 PM HST.

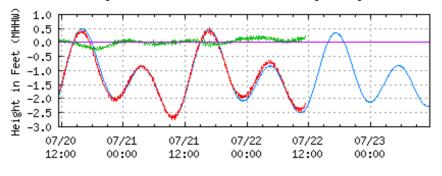
\$\$

Forecaster Kodama

For the purpose of timely release, data contained within this QuickLook have undergone a "limited" NOS Quality Assurance/Control; however, the data have not yet undergone final verification. All data subject to NOS verification.

Jump to: <u>Hilo, Hilo Bay, Kuhio Bay - Water Level, Hilo, Hilo Bay, Kuhio Bay - Winds, Hilo, Hilo Bay, Kuhio Bay - Barometric, Kawaihae - Water Level, Kawaihae - Winds, Kawaihae - Barometric, Kahului, Kahului Harbor - Water Level, Kahului, Kahului Harbor - Winds, Honolulu - Water Level, Honolulu - Winds, Nawiliwili - Water Level, Nawiliwili - Winds</u>

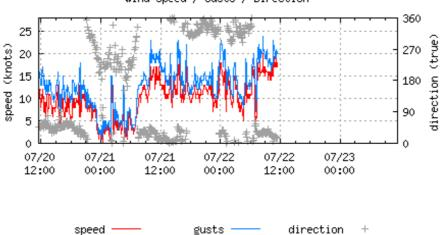
NOAA/NOS/CO-OPS <u>1617760 Hilo, Hilo Bay, Kuhio Bay, HI</u> Preliminary Water Level, relative to Mean Higher High Water(MHHW)



Predicted Tide (Obs-Pred) (Obs-Pred) MHHW

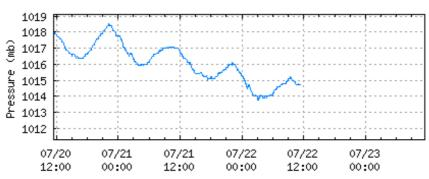
Last Observed Sample: 07/22/2016 11:18 (HST). Data relative to MHHW Observed: -2.15 ft. Predicted: -2.40 ft. Residual: 0.25 ft. Historical Maximum Water Level: Jan 20 1981, 1.37 ft. Next High Tide: 07/22/2016 17:17 (HST), 0.34 ft.

NOAA/NOS/CO-OPS 1617760 Hilo, Hilo Bay, Kuhio Bay, HI Wind Speed / Gusts / Direction



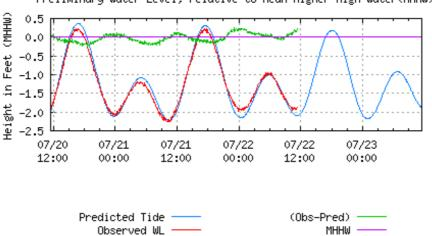
Last Observed Sample: 07/22/2016 11:18 (HST) Wind Speed: 17 knots Gusts: 20 knots Direction: 16° T

NOAA/NOS/CO-OPS <u>1617760 Hilo, Hilo Bay, Kuhio Bay, HI</u> Barometric Pressure



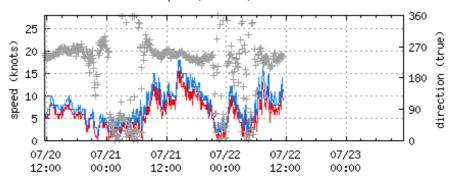
barometric pressure ——
Last Observed Sample: 07/22/2016 11:18 (HST)
Barometric Pressure: 1014.7 mb

NOAA/NOS/CO-OPS <u>1617433 Kawaihae</u>, <u>HI</u> Preliminary Water Level, relative to Mean Higher High Water(MHHW)



Last Observed Sample: 07/22/2016 11:18 (HST). Data relative to MHHW Observed: -1.87 ft. Predicted: -2.09 ft. Residual: 0.22 ft. Historical Maximum Water Level: Dec 13 2008, 1.22 ft. Next High Tide: 07/22/2016 18:06 (HST), 0.18 ft.

NOAA/NOS/CO-OPS <u>1617433 Kawaihae, HI</u> Wind Speed / Gusts / Direction



speed gusts direction + Last Observed Sample: 07/22/2016 11:18 (HST)

Wind Speed: 9 knots Gusts: 11 knots Direction: 244° T

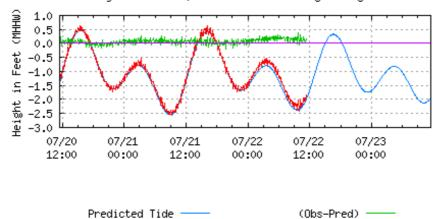
NOAA/NOS/CO-OPS <u>1617433 Kawaihae, HI</u> Barometric Pressure



barometric pressure ---

Last Observed Sample: 07/22/2016 11:18 (HST)
Barometric Pressure: 1012.7 mb

NOAA/NOS/CO-OPS 1615680 Kahului, Kahului Harbor, HI Preliminary Water Level, relative to Mean Higher High Water(MHHW)



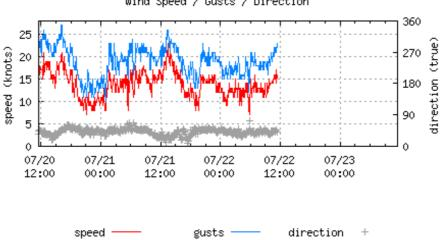
Last Observed Sample: 07/22/2016 11:18 (HST). Data relative to MHHW Observed: -1.84 ft. Predicted: -2.00 ft. Residual: 0.16 ft. Historical Maximum Water Level: Dec 20 1968, 1.23 ft.

MHHW

Observed WL

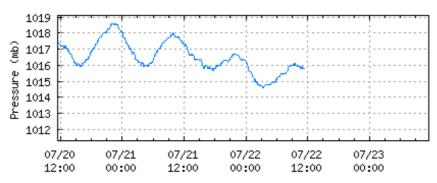
Next High Tide: 07/22/2016 16:37 (HST), 0.33 ft.

NOAA/NOS/CO-OPS 1615680 Kahului, Kahului Harbor, HI Wind Speed / Gusts / Direction



Last Observed Sample: 07/22/2016 11:18 (HST) Wind Speed: 16 knots Gusts: 23 knots Direction: 41° T

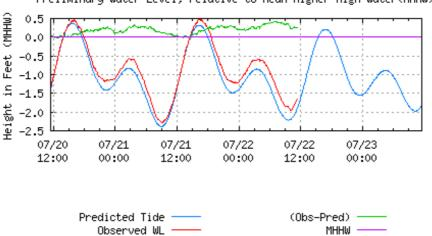
NOAA/NOS/CO-OPS 1615680 Kahului, Kahului Harbor, HI Barometric Pressure



barometric pressure ——
Last Observed Sample: 07/22/2016 11:18 (HST)

Barometric Pressure: 1015.8 mb

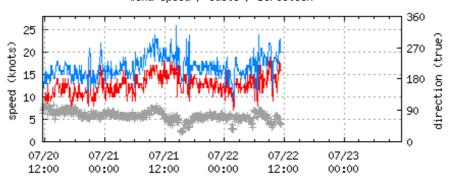
NOAA/NOS/CO-OPS <u>1612480 Mokuoloe, HI</u> Preliminary Water Level, relative to Mean Higher High Water(MHHW)



Last Observed Sample: 07/22/2016 11:18 (HST). Data relative to MHHW Observed: -1.65 ft. Predicted: -1.91 ft. Residual: 0.26 ft.

Historical Maximum Water Level: Jan 8 1974, 1.46 ft. Next High Tide: 07/22/2016 16:49 (HST), 0.21 ft.

$\begin{array}{c} NOAA/NOS/CO\text{-}OPS \ \underline{1612480 \ Mokuoloe, HI} \\ \text{Wind Speed / Gusts / Direction} \end{array}$



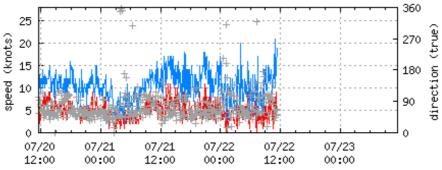
speed — gusts — direction + Last Observed Sample: 07/22/2016 11:18 (HST)
Wind Speed: 16 knots Gusts: 20 knots Direction: 49° T

NOAA/NOS/CO-OPS 1612340 Honolulu, HI

	1-:1-4	. !-		11				
This data type is not currently available from this station.								
-	availai	ole from	i this sta	ation.				

Last Observed Sample: 07/22/2016 11:18 (HST). Data relative to MHHW Observed: -1.53 ft. Predicted: -1.80 ft. Residual: 0.27 ft. Historical Maximum Water Level: Feb 14 1967, 1.49 ft. Next High Tide: 07/22/2016 18:06 (HST), 0.24 ft.

NOAA/NOS/CO-OPS 1612340 Honolulu, HI Wind Speed / Gusts / Direction



speed gusts direction + Last Observed Sample: 07/22/2016 11:18 (HST)

Wind Speed: 5 knots Gusts: 19 knots Direction: 67° T

NOAA/NOS/CO-OPS 1611400 Nawiliwili, HI Preliminary Water Level, relative to Mean Higher High Water(MHHW) Height in Feet (MHHW) 1.0 0.5 0.0 -0.5 -1.0 -1.5 -2.0 07/20 07/21 07/21 07/22 07/22 07/23 12:00 00:00 12:00 00:00 12:00 00:00

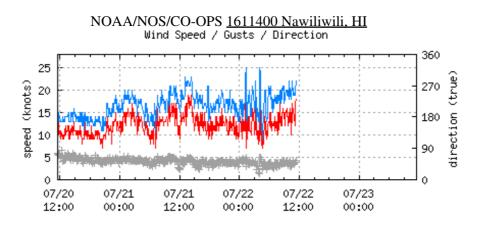
Last Observed Sample: 07/22/2016 11:24 (HST). Data relative to MHHW Observed: -1.38 ft. Predicted: -1.70 ft. Residual: 0.32 ft. Historical Maximum Water Level: Sep 11 1992, 3.15 ft. Next High Tide: 07/22/2016 17:50 (HST), 0.17 ft.

(Obs-Pred)

MHHW

Predicted Tide

Observed WL



speed — gusts — direction + Last Observed Sample: 07/22/2016 11:24 (HST)
Wind Speed: 18 knots Gusts: 22 knots Direction: 56° T

Latest Water Level Observations on MHHW

Station ID	Station Name	Date/Time	Observed Water Level	Predicted Tide	Residual Water Level	24 Hour Maximum Storm Tide
1617760	Hilo, Hilo Bay, Kuhio Bay, HI	07/22/2016 11:18 (HST)	-2.15 ft	-2.40 ft	0.25 ft	0.51 ft
1617433	Kawaihae, HI	07/22/2016 11:18 (HST)	-1.87 ft	-2.09 ft	0.22 ft	0.23 ft
1615680	Kahului, Kahului Harbor, HI	07/22/2016 11:18 (HST)	-1.84 ft	-2.00 ft	0.16 ft	0.65 ft
1612480	Mokuoloe, HI	07/22/2016 11:18 (HST)	-1.65 ft	-1.91 ft	0.26 ft	0.49 ft
1612340	Honolulu, HI	07/22/2016 11:18 (HST)	-1.53 ft	-1.80 ft	0.27 ft	0.49 ft
1611400	Nawiliwili, HI	07/22/2016 11:24 (HST)	-1.38 ft	-1.70 ft	0.32 ft	0.61 ft

Center for Operational Oceanographic Products & Services (CO-OPS) | National Ocean Service (NOS) National Oceanic and Atmospheric Administration | U.S. Department of Commerce